Daytona Beach Shores Demographic Profile



City Area: City Hall:

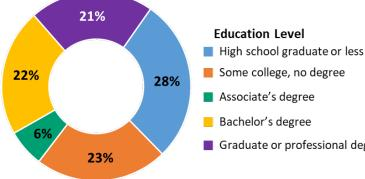
0.9 square miles 2990 S. Atlantic Avenue Daytona Beach Shores, FL 32118 386-763-5373 | www.dbshores.org



Photo credit: City of Daytona Beach Shores

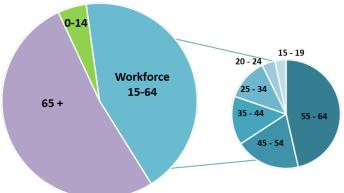
DAYTONA BEACH SHORES	2010 Census	2023 Estimate	13 Year Comparison	2028 Projected	
Population	4,445	5,002	12.5%	4,936	Per Capita Income: \$51,280
Households	2,550	2,962	16.2%	2,955	
Families	1,363	1,410	3.4%	1,403	
Average Household Size	1.73	1.69	-2.3%	1.67	Average Household Income: \$86,598
Owner Occupied Housing Units	1,897	2,297	21.1%	2,328	
Renter Occupied Housing Units	653	665	1.8%	627	Average Home Value: \$432,999
Median Age	61.5	65.8	7.0%	67.5	

Education Attainment (Population 25 years and over)



- Graduate or professional degree

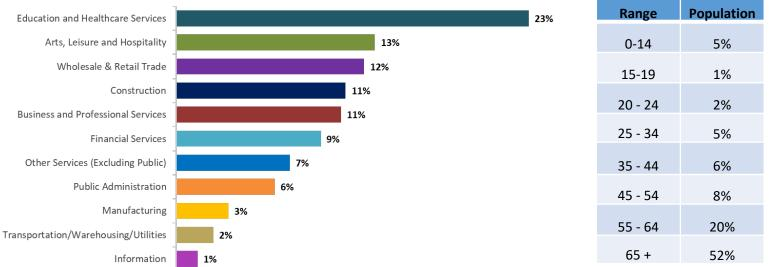




Age

Percent of

Civilian Labor Force by Industry



Visuals created by: Volusia County Economic Development. Sources: US Census, Census 2010 Summary File 1. Esri forecasts for 2023 and 2028, U.S. Census American Community Survey Education Attainment 5-year estimate 2021, Zillow Home Value Index (ZHVI) – Single Family Home Typical Home Value 12-month Average