Oak Hill Demographic Profile



City Area: 11.1 square miles

City Hall: 234 US Highway 1

Oak Hill, FL 32759

386-345-3522 | <u>www.oakhillfl.com</u>



Photo credit: City of Oak Hill

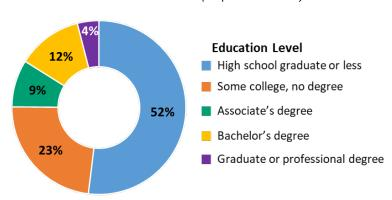
OAK HILL	2010 Census	2023 Estimate	13 Year Comparison	2028 Projected
Population	1,916	1,997	4.2%	2,866
Households	903	953	5.5%	1,417
Families	539	541	0.4%	784
Average Household Size	2.12	2.10	-0.9%	2.02
Owner Occupied Housing Units	731	703	-3.8%	1,177
Renter Occupied Housing Units	172	250	45.3%	240
Median Age	53.8	56.5	5.0%	57.8

Per Capita Income: \$35,357

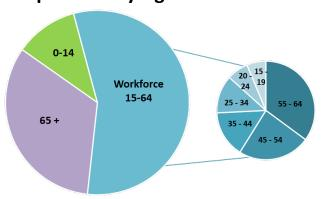
Average Household Income: \$74,090

Average Home Value: \$331,787

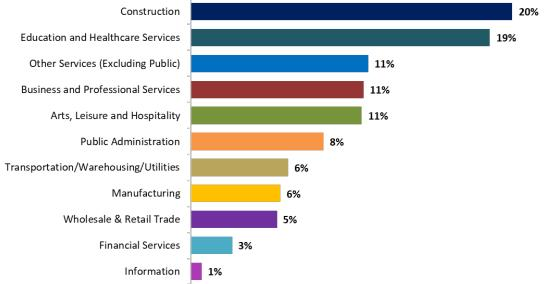
Education Attainment (Population 25 years and over)



Population by Age



Civilian Labor Force by Industry



Age Range	Percent of Population
0-14	11%
15-19	3%
20 - 24	4%
25 - 34	7%
35 - 44	9%
45 - 54	13%
55 - 64	19%
65 +	34%