## **Ponce Inlet Demographic Profile**



City Area: 6.4 square miles

City Hall: 4300 S. Atlantic Ave.

Ponce Inlet, FL 32127

386-236-2150 | www.ponce-inlet.org



Photo credit: Daytona Beach Area CVB

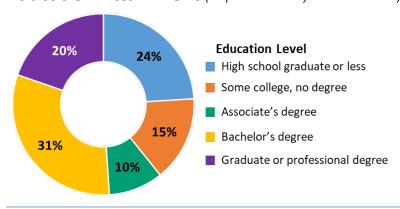
PONCE INLET	2010 Census	2023 Estimate	13 Year Comparison	2028 Projected
Population	3,032	3,330	9.8%	3,249
Households	1,535	1,706	11.1%	1,682
Families	1,022	1,115	9.1%	1,094
Average Household Size	1.98	1.95	-1.5%	1.93
Owner Occupied Housing Units	1,323	1,529	15.6%	1,516
Renter Occupied Housing Units	212	177	-16.5%	166
Median Age	60.8	63.9	5.1%	65.4

Per Capita Income: \$69,991

Average Household Income: \$136,618

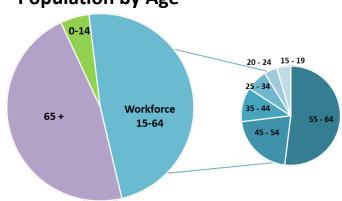
Average Home Value: \$669,100

## **Education Attainment** (Population 25 years and over)

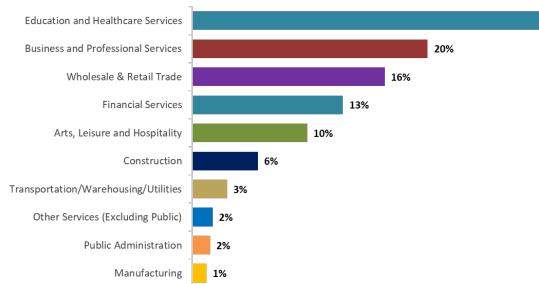


## **Population by Age**

29%



## **Civilian Labor Force by Industry**



Age Range	Percent of Population		
0-14	5%		
15-19	2%		
20 - 24	2%		
25 - 34	3%		
35 - 44	5%		
45 - 54	10%		
55 - 64	25%		
65 +	47%		