Port Orange Demographic Profile



City Area: 28.9 square miles

City Hall: 1000 City Center Circle

Port Orange, FL 32129

386-506-5563 | <u>www.port-orange.org</u>



Photo credit: City of Port Orange

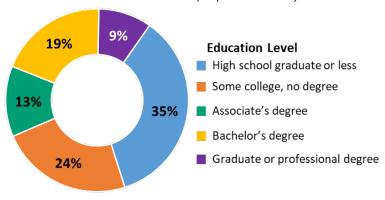
PORT ORANGE	2010 Census	2023 Estimate	13 Year Comparison	2028 Projected
Population	56,627	64,407	13.7%	68,418
Households	25,178	28,466	13.1%	30,313
Families	15,701	17,445	11.1%	18,604
Average Household Size	2.24	2.24	0.0%	2.24
Owner Occupied Housing Units	19,158	20,883	9.0%	22,601
Renter Occupied Housing Units	6,020	7,583	26.0%	7,712
Median Age	47.4	52.3	10.3%	53.0

Per Capita Income: \$34,801

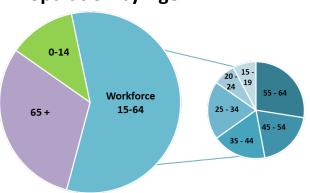
Average Household Income: \$78,709

Average Home Value: \$365,318

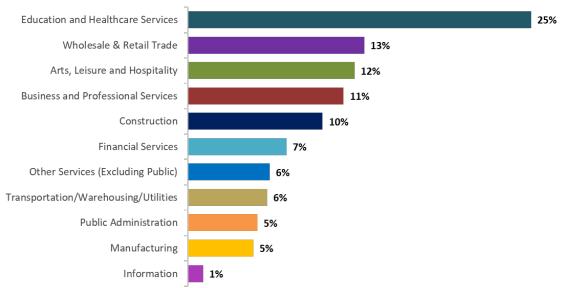
Education Attainment (Population 25 years and over)



Population by Age



Civilian Labor Force by Industry



Age Range	Percent of Population	
0-14	12%	
15-19	5%	
20 - 24	4%	
25 - 34	11%	
35 - 44	11%	
45 - 54	11%	
55 - 64	16%	
65 +	31%	

Visuals created by: Volusia County Economic Development. **Sources:** US Census, Census 2010 Summary File 1. Esri forecasts for 2023 and 2028, U.S. Census American Community Survey Education Attainment 5-year estimate 2021, Zillow Home Value Index (ZHVI) – Single Family Home Typical Home Value 12-month Average