## South Daytona Demographic Profile



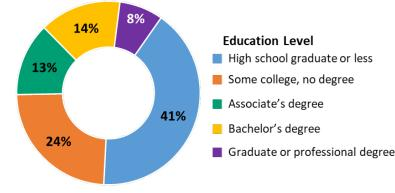
City Area: 5 square miles City Hall: 1672 Ridgewood Ave. South Daytona, FL 32129 386-322-3000 | www.southdaytona.org



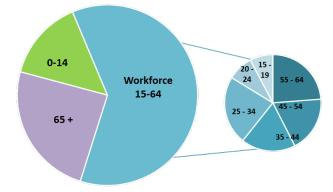
Photo credit: City of South Daytona

SOUTH DAYTONA	2010 Census	2023 Estimate	13 Year Comparison	2028 Projected	
Population	12,268	13,365	8.9%	13,176	<b>Per Capita Income:</b> \$29,545
Households	5,539	6,155	11.1%	6,135	
Families	3,152	3,443	9.2%	3,403	Average Household Income: \$64,141
Average Household Size	2.20	2.16	-1.8%	2.14	
Owner Occupied Housing Units	3,494	3,785	8.3%	3,832	
Renter Occupied Housing Units	2,044	2,370	15.9%	2,303	Average Home Value: \$279,177
Median Age	43.9	45.2	3.0%	45.7	

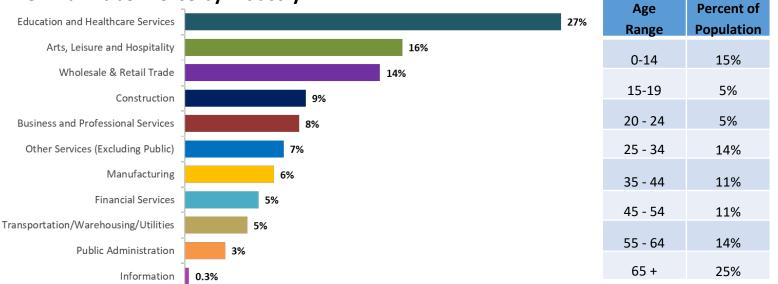
## Education Attainment (Population 25 years and over)



## Population by Age



## **Civilian Labor Force by Industry**



Visuals created by: Volusia County Economic Development. Sources: US Census, Census 2010 Summary File 1. Esri forecasts for 2023 and 2028, U.S. Census American Community Survey Education Attainment 5-year estimate 2021, Zillow Home Value Index (ZHVI) – Single Family Home Typical Home Value 12-month Average