Daytona Beach Shores Demographic Profile



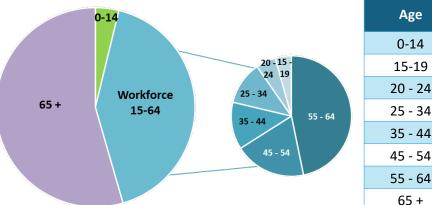
City Area: City Hall: 0.9 square miles
2990 S. Atlantic Avenue
Daytona Beach Shores, FL 32118
386-763-5373 | www.dbshores.org



Photo credit: City of Daytona Beach Shores

Daytona Beach Shores	Census 2010	Census 2020	2024 Estimate	2029 Projected
Population	4,181	5,008	5 <i>,</i> 028	5,062
Households	2,393	2,961	3,022	3,089
Families	1,258	1,537	1,535	1,545
Average Household Size	1.72	1.69	1.66	1.64
Owner Occupied Housing Units	1,737	2,184	2,296	2,465
Renter Occupied Housing Units	656	777	726	624
Median Age	65.0	67.0	66.6	68.0

Population by Age



Civilian Labor Force by Industry



Average Household Income \$99,412

Per Capita Income \$59,750



Average Home Value \$420,305

Percent of

Population

4%

2%

2%

5%

5%

8%

20%

54%

15%

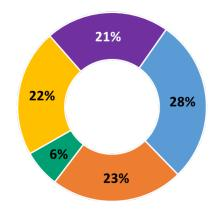
15%

15%

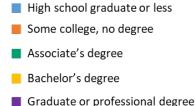
14%

Education Attainment

(Population 25 years and over)







Visuals created by: Volusia County Economic Development. Sources: US Census, Census 2010 Summary File 1. Esri forecasts for 2024 and 2029, Zillow Home Value Index (ZHVI) – Single Family Home Typical Home Value as of 9/30/2024