Ponce Inlet Demographic Profile



City Area: 6.4 square miles

City Hall: 4300 S. Atlantic Ave.

Ponce Inlet, FL 32127

386-236-2150 | www.ponce-inlet.org



Photo credit: Daytona Beach Area CVB

Ponce Inlet	Census 2010	Census 2020	2024 Estimate	2029 Projected
Population	3,032	3,364	3,361	3,347
Households	1,535	1,716	1,730	1,754
Families	1,022	1,154	1,140	1,151
Average Household Size	1.98	1.96	1.94	1.91
Owner Occupied Housing Units	1,323	1,553	1,577	1,622
Renter Occupied Housing Units	212	163	153	132
Median Age	60.8	64.5	65.5	67.0

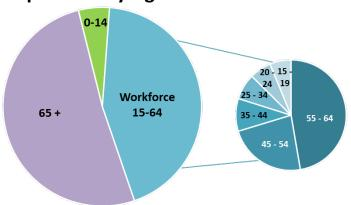
Average Household Income \$166,231

Per Capita Income \$85,564



Average Home Value \$672,436

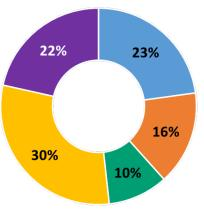
Population by Age



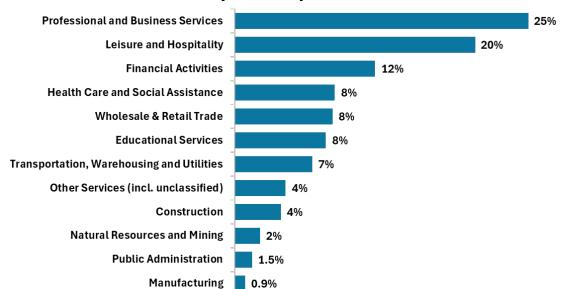
Age	Percent of Population		
0-14	5%		
15-19	3%		
20 - 24	3%		
25 - 34	3%		
35 - 44	4%		
45 - 54	10%		
55 - 64	21%		
65 +	51%		

Education Attainment

(Population 25 years and over)



Civilian Labor Force by Industry



Education Level

- High school graduate or less
- Some college, no degree
- Associate's degree
- Bachelor's degree
- Graduate or professional degree