#### Port Orange Demographic Profile



City Area: 28.9 square miles

City Hall: 1000 City Center Circle

Port Orange, FL 32129

386-506-5563 | <u>www.port-orange.org</u>



Photo credit: City of Port Orange

Port Orange	Census 2010	Census 2020	2024 Estimate	2029 Projected
Population	56,590	62,608	64,771	69,015
Households	25,162	27,510	28,770	30,952
Families	15,612	16,975	17,430	18,776
Average Household Size	2.24	2.26	2.23	2.21
Owner Occupied Housing Units	18,944	20,100	21,336	23,764
Renter Occupied Housing Units	6,218	7,410	7,434	7,188
Median Age	47.1	48.9	50.0	50.4

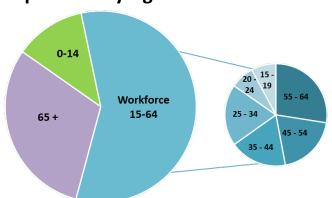
# Average Household Income \$87,151

## Per Capita Income \$38,726



Average Home Value \$363,350

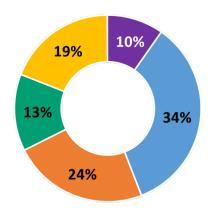
#### **Population by Age**



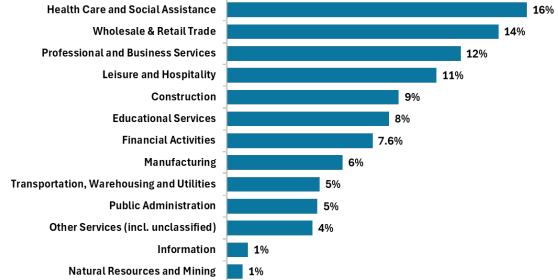
Age	Percent of Population		
0-14	13%		
15-19	5%		
20 - 24	5%		
25 - 34	11%		
35 - 44	11%		
45 - 54	11%		
55 - 64	14%		
65 +	30%		

#### **Education Attainment**

(Population 25 years and over)



### Civilian Labor Force by Industry



#### **Education Level**

- High school graduate or less
- Some college, no degree
- Associate's degree
- Bachelor's degree
- Graduate or professional degree